

# Block: A (DWG)

Floor Name	Total Built Up Area (Sq.mt.)	Deductions (Area in Sq.mt.)		Area (Sq.mt.)	Total FAR Area	Tnmt (No.)	
	Area (Sq.IIII.)	StairCase Parking		Resi.	(Sq.mt.)		
Terrace Floor	12.72	12.72	0.00	0.00	0.00	00	
Second Floor	37.80	0.00	0.00	37.80	37.80	00	
First Floor	58.24	0.00	0.00	58.24	58.24	01	
Ground Floor	58.24	0.00	0.00	58.24	58.24	01	
Stilt Floor	58.24	0.00	51.16	0.00	7.08	00	
Total:	225.24	12.72	51.16	154.28	161.36	02	
Total Number of							
Same Blocks	1						
:							
Total:	225.24	12.72	51.16	154.28	161.36	02	

# UnitBUA Table for Block :A (DWG)

FLOOR	Name	UnitBUA Type	UnitBUA Area	Carpet Area	No. of Rooms	No. of Tenement
GROUND FLOOR PLAN	01	FLAT	43.96	40.01	4	1
FIRST FLOOR PLAN	SPLIT DUPLEX	FLAT	67.48	64.89	4	1
SECOND FLOOR PLAN	SPLIT DUPLEX	FLAT	0.00	0.00	2	0
Total:	-	-	111.44	104.90	10	2

# Required Parking(Table 7a)

Block	Type	SubUse	Area	Ur	nits		Car	
Name	Name Type	Subose	(Sq.mt.)	Reqd.	Prop.	Reqd./Unit	Reqd.	Prop.
A (DWG)	Residential	Plotted Resi development	50 - 225	1	-	1	1	-
	Total :		-	-	-	-	1	2

# Parking Check (Table 7b)

Vehicle Type		Reqd.	Achieved		
verlicle Type	No.	Area (Sq.mt.)	No.	Area (Sq.mt.)	
Car	1	13.75	2	27.50	
Total Car	1	13.75	2	27.50	
TwoWheeler	-	13.75	0	0.00	
Other Parking	-	-	-	23.66	
Total		27.50		51.16	

# FAR &Tenement Details

Block	No. of Same Bldg	Total Built Up Area (Sq.mt.)	Deductions (Area in Sq.mt.)		Proposed FAR Area (Sq.mt.)	Total FAR Area (Sq.mt.)	Tnmt (No.)
			StairCase	Parking	Resi.		
A (DWG)	1	225.24	12.72	51.16	154.28	161.36	02
Grand Total:	1	225.24	12.72	51.16	154.28	161.36	2.00

### Approval Condition:

### This Plan Sanction is issued subject to the following conditions:

1. Sanction is accorded for the Residential Building at 43/1 , RS PALYA MAIN ROAD , BYTAGUTTEPALYA,KAMMANAHALLI, Bangalore.

a). Consist of 1Stilt + 1Ground + 2 only.

2. Sanction is accorded for Residential use only. The use of the building shall not be deviated to any 3.51.16 area reserved for car parking shall not be converted for any other purpose.

4.Development charges towards increasing the capacity of water supply, sanitary and power main has to be paid to BWSSB and BESCOM if any.

5. Necessary ducts for running telephone cables, cubicles at ground level for postal services & space for dumping garbage within the premises shall be provided.

6. The applicant shall INSURE all workmen involved in the construction work against any accident / untoward incidents arising during the time of construction. 7. The applicant shall not stock any building materials / debris on footpath or on roads or on drains.

The debris shall be removed and transported to near by dumping yard. 8. The applicant shall maintain during construction such barricading as considered necessary to prevent dust, debris & other materials endangering the safety of people / structures etc. in

9. The applicant shall plant at least two trees in the premises. 10.Permission shall be obtained from forest department for cutting trees before the commencement

11.License and approved plans shall be posted in a conspicuous place of the licensed premises. The building license and the copies of sanctioned plans with specifications shall be mounted on a frame and displayed and they shall be made available during inspections.

12.If any owner / builder contravenes the provisions of Building Bye-laws and rules in force, the Architect / Engineer / Supervisor will be informed by the Authority in the first instance, warned in the second instance and cancel the registration if the same is repeated for the third time. 13. Technical personnel, applicant or owner as the case may be shall strictly adhere to the duties and responsibilities specified in Schedule - IV (Bye-law No. 3.6) under sub section IV-8 (e) to (k). 14. The building shall be constructed under the supervision of a registered structural engineer. 15.On completion of foundation or footings before erection of walls on the foundation and in the case

of columnar structure before erecting the columns "COMMENCEMENT CERTIFICATE" shall be obtained. 16.Drinking water supplied by BWSSB should not be used for the construction activity of the building. 17. The applicant shall ensure that the Rain Water Harvesting Structures are provided & maintained in good repair for storage of water for non potable purposes or recharge of ground water at all times having a minimum total capacity mentioned in the Bye-law 32(a).

18.If any owner / builder contravenes the provisions of Building Bye-laws and rules in force, the authority will inform the same to the concerned registered Architect / Engineers / Supervisor in the first instance, warn in the second instance and cancel the registration of the professional if the same is repeated for the third time.

19. The Builder / Contractor / Professional responsible for supervision of work shall not shall not materially and structurally deviate the construction from the sanctioned plan, without previous approval of the authority. They shall explain to the owner s about the risk involved in contravention of the provisions of the Act, Rules, Bye-laws, Zoning Regulations, Standing Orders and Policy Orders of

20.In case of any false information, misrepresentation of facts, or pending court cases, the plan sanction is deemed cancelled.

Special Condition as per Labour Department of Government of Karnataka vide ADDENDUM (HosadaagiHoodike) Letter No. LD/95/LET/2013, dated: 01-04-2013 :

Applicant / Builder / Owner / Contractor and the construction workers working in the construction site with the "Karnataka Building and Other Construction workers Welfare Board"should be strictly adhered to

2. The Applicant / Builder / Owner / Contractor should submit the Registration of establishment and list of construction workers engaged at the time of issue of Commencement Certificate. A copy of the same shall also be submitted to the concerned local Engineer in order to inspect the establishment and ensure the registration of establishment and workers working at construction site or work place. 3. The Applicant / Builder / Owner / Contractor shall also inform the changes if any of the list of workers engaged by him.

4.At any point of time No Applicant / Builder / Owner / Contractor shall engage a construction worker in his site or work place who is not registered with the "Karnataka Building and Other Construction workers Welfare Board".

1.Accommodation shall be provided for setting up of schools for imparting education to the children o f construction workers in the labour camps / construction sites.

2.List of children of workers shall be furnished by the builder / contractor to the Labour Departmen which is mandatory.

3.Employment of child labour in the construction activities strictly prohibited. 4. Obtaining NOC from the Labour Department before commencing the construction work is a must. 5.BBMP will not be responsible for any dispute that may arise in respect of property in question. 6.In case if the documents submitted in respect of property in question is found to be false or fabricated, the plan sanctioned stands cancelled automatically and legal action will be initiated.

# Block USE/SUBUSE Details

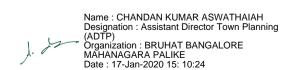
Block Name	lock Name Block Use		Block Structure	Block Land Use Category	
A (DWG)	Residential	Plotted Resi development	Bldg upto 11.5 mt. Ht.	R	

# SCHEDULE OF JOINERY:

BLOCK NAME	NAME	LENGTH	HEIGHT	NOS		
A (DWG)	D2	0.76	2.10	03		
A (DWG)	D1	0.90	2.10	04		
A (DWG)	MD	1.05	2.10	02		
SCHEDULE OF JOINERY:						

BLOCK NAME	NAME	LENGTH	HEIGHT	NOS
A (DWG)	V	1.20	0.60	03
A (DWG)	W2	1.50	1.20	02
A (DWG)	W	2.00	1.20	13

The plans are approved in accordance with the acceptance for approval by the Assistant Director of town planning (EAST ) on date:22/11/2019 vide lp number: BBMP/Ad.Com./FST/0993/19-20 to terms and conditions laid down along with this building plan approval. Validity of this approval is two years from the date of issue.



# ASSISTANT DIRECTOR OF TOWN PLANNING (EAST

# BHRUHAT BENGALURU MAHANAGARA PALIKE



PLOT BOUNDARY ABUTTING ROAD

EXISTING (To be demolished)

PROPOSED WORK (COVERAGE AREA) EXISTING (To be retained)

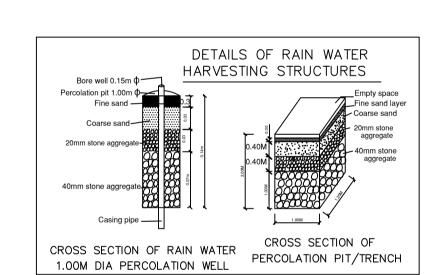


AREA STATEMENT (BBMP)	VERSION NO.: 1.0.11	
AREA STATEMENT (BBINIT)	VERSION DATE: 01/11/2018	
PROJECT DETAIL:		
Authority: BBMP	Plot Use: Residential	
Inward_No: BBMP/Ad.Com./EST/0993/19-20	Plot SubUse: Plotted Resi development	
Application Type: Suvarna Parvangi	Land Use Zone: Residential (Main)	
Proposal Type: Building Permission	Plot/Sub Plot No.: 43/1	
Nature of Sanction: New	Khata No. (As per Khata Extract): 43/1	
Location: Ring-II	Locality / Street of the property: RS PALYA MA BYTAGUTTEPALYA,KAMMANAHALLI	IN ROAD,
Building Line Specified as per Z.R: NA		
Zone: East		
Ward: Ward-028		
Planning District: 217-Kammanahalli		
AREA DETAILS:		SQ.MT.
AREA OF PLOT (Minimum)	(A)	99.18
NET AREA OF PLOT	(A-Deductions)	99.18
COVERAGE CHECK		
Permissible Coverage area (75.0)	,	74.39
Proposed Coverage Area (58.72	,	58.24
Achieved Net coverage area ( 58	,	58.24
Balance coverage area left (16.2	8%)	16.15
FAR CHECK		
Permissible F.A.R. as per zoning	, ,	173.57
Additional F.A.R within Ring I and	, ,	0.00
Allowable TDR Area (60% of Per	,	0.00
Premium FAR for Plot within Impa	act Zone ( - )	0.00
Total Perm. FAR area ( 1.75 )		173.57
Residential FAR (95.61%)		154.28
Proposed FAR Area		161.36
Achieved Net FAR Area ( 1.63 )		161.36
Balance FAR Area ( 0.12 )		12.21
BUILT UP AREA CHECK		
Proposed BuiltUp Area		225.24
Achieved BuiltUp Area		225.24

### Approval Date: 11/22/2019 4:13:26 PM

# Payment Details

Sr No.	Challan	Receipt	Amount (INR)	Payment Mode	Transaction	Payment Date	Remark
	Number	Number	Amount (INIX)	ayment wode	Number	1 ayınıcını Date	Remark
1	BBMP/25991/CH/19-20	BBMP/25991/CH/19-20	1014	Online	9337879537	11/11/2019	
1	DDIVIP/20991/CH/19-20	DDIVIP/2099 I/CH/ 19-20	1014	Online	9337679337	7:26:07 AM	-
	No.		Amount (INR)	Remark			
	1	Scrutiny Fee			1014	-	



OWNER / GPA HOLDER'S SIGNATURE

OWNER'S ADDRESS WITH ID NUMBER & CONTACT NUMBER: N.MOHAMMED SUHALE 8-4-55086, A.G COLONY, NATRAJ NAGAR

ARCHITECT/ENGINEER /SUPERVISOR 'S SIGNATURE Raju. R #37/1, Kanakadasa Layout, Tank Bund Road, Lingaraj Puram. #37/1,

Kanakadasa Layout, Tank Bund Road , Lingaraj Puram.

BCC/BL-3.6/E-3945/2014-15



PROJECT TITLE:


PROPOSED RESIDENTIAL BUILDING ON NEW MUNCIPAL NO:43/1, PID NO:87-352-43/1, SITUATED AT BYATAGUTTEPALYA, R S PALYA MAIN ROAD, WARD NO :28, BANGALORE.

**DRAWING TITLE:** 

617685502-11-11-2019 06-39-09\$\_\$25X42

SUHALE

SHEET NO: 1



SCALE: 1:100